
National Planning Framework Submission



Tivoli + City Quays






Appendix 1 March 2017

Contents





Section 1

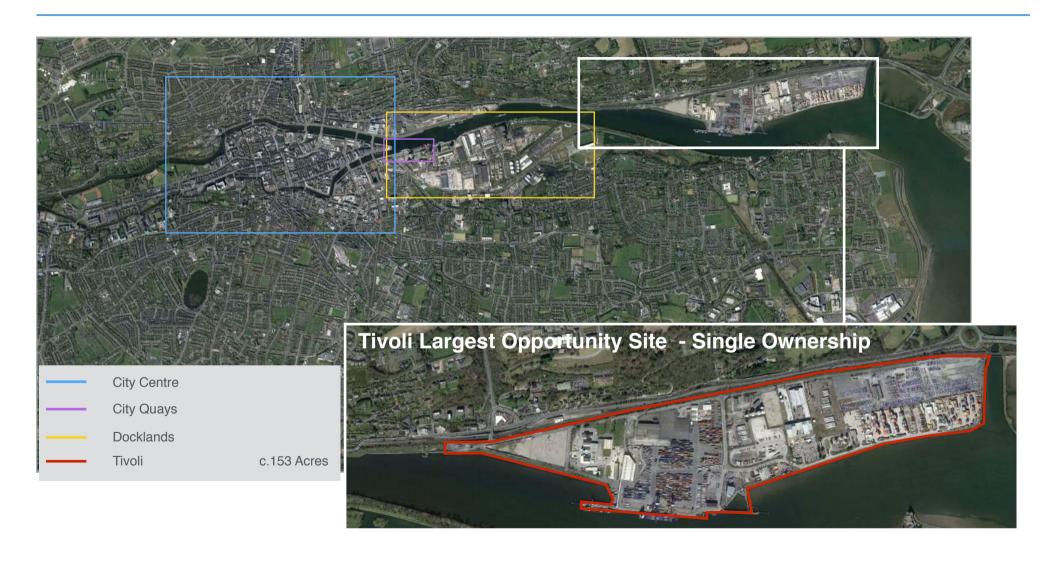
Context of Site

Section 2

Factors Influencing Potential

Context of Site(s)
Location Map








Context of Site(s)

Relationship Between City Centre + City Quays + Docklands + Tivoli

Tivoli



City Quays + Docklands

City Centre

Factors Influencing Potential Largest Opportunity Site - Tivoli



What are the Game Changers

Relocation of Container Business

Delivery of M28 + Dunkettle Roundabout

Rights of Lease Renewal

Seveso Activities

Provision of Service Infrastructure

Access + Transportation Infrastructure Improvements

Planning Policy + Timeframes



Factors Influencing Potential Seveso Consultation Zones - Tivoli



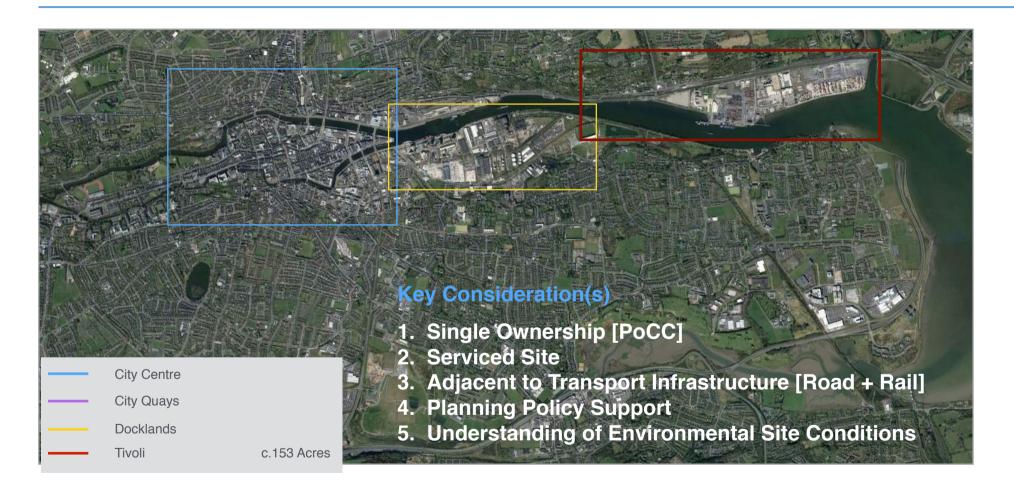
Key Consideration

1. c. 6 Acres Outside Consultation Zone(s) - 550 and 650m



Factors Influencing Potential

On the Basis of Seveso Relocation: Coherency of Development with City + Docklands





Factors Influencing Potential

Capability + Capacity Analysis: Utility Infrastructure





Factors Influencing Potential

Capability + Capacity Analysis: Access + Transportation Infrastructure Improvements



Key Consideration

1. Role of the M28 to Ringaskiddy in Context of Port Relocation